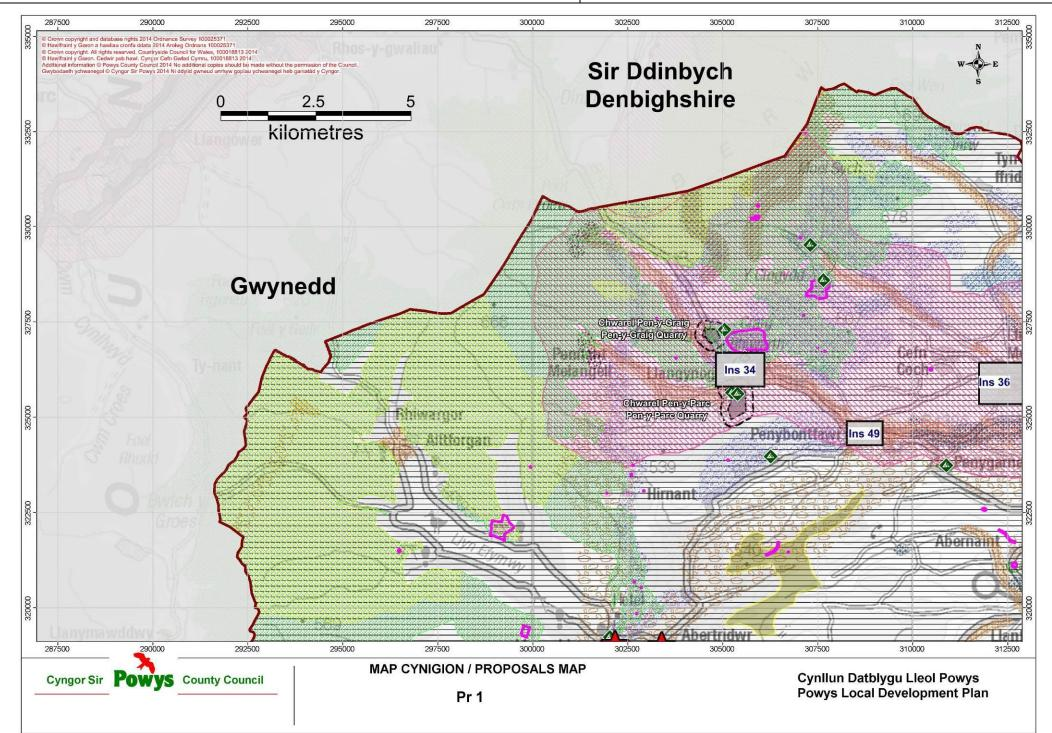

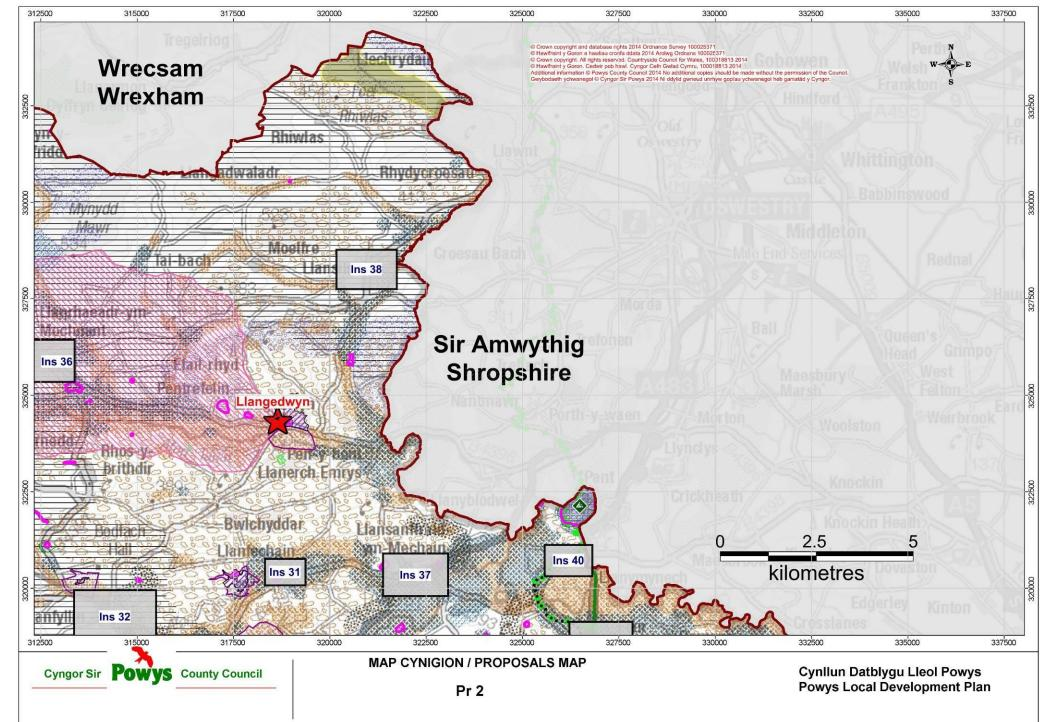
Matters Arising Change (MAC) Ref: MAC M2 (PART)	Map Number / Name:	Pr 1 / Proposals Map 1
Matters Arising Change:	Reason:	
Addition of Welsh Language Strongholds to the Map	To Support Policy DM12 – Welsh Language Speaking Strongholds	
Addition of Solar Local Search Area (x1)	To Support Revised Policy RE1 – Renewable Energy	
Removal of Wind Local Search Area	To Reflect Revised Policy RE1 – Renewable Energy	






© Crown copyright and database rights 2017 Ordnance Survey 100025371.

Matters Arising Change (MAC) Ref: MAC M3 (PART)	Map Number / Name:	Pr 2 / Proposals Map 2
Matters Arising Change:	Reason:	
Addition of Welsh Language Strongholds to the Map	To Support Policy DM12 – Welsh Language Speaking Strongholds	
Addition of Solar Local Search Area (x1)	To Support Revised Policy	RE1 – Renewable Energy



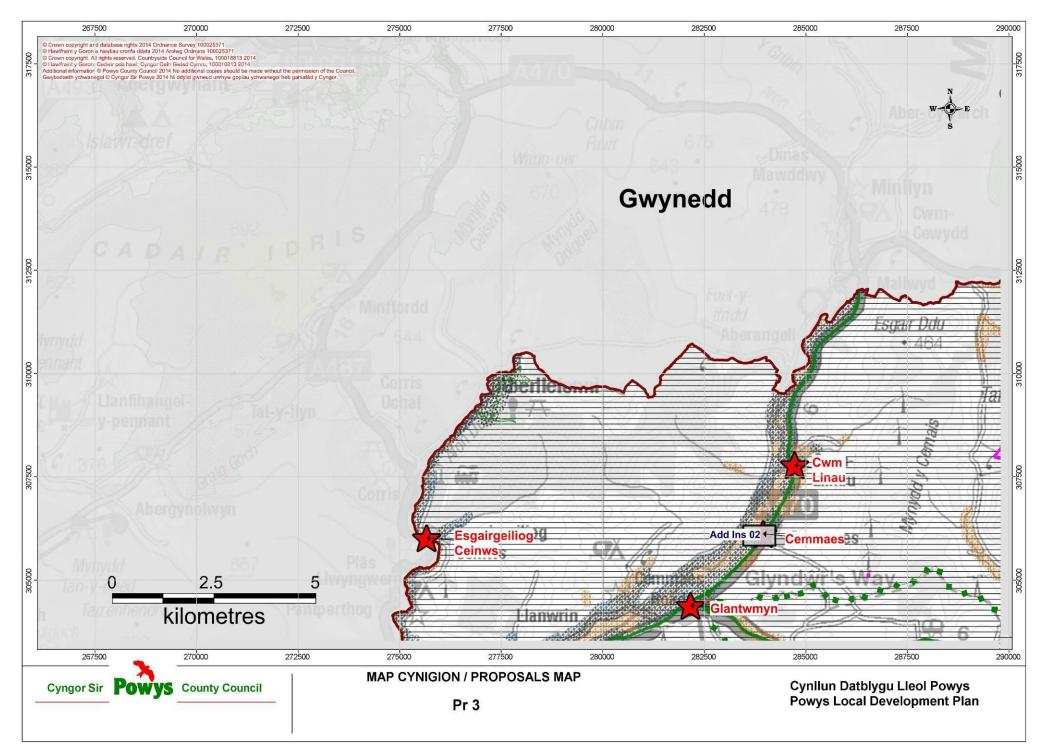


© Crown copyright and database rights 2017 Ordnance Survey 100025371.

Additional information © Powys CC (2017) No additional copies should be made without the permission of the Council.

6

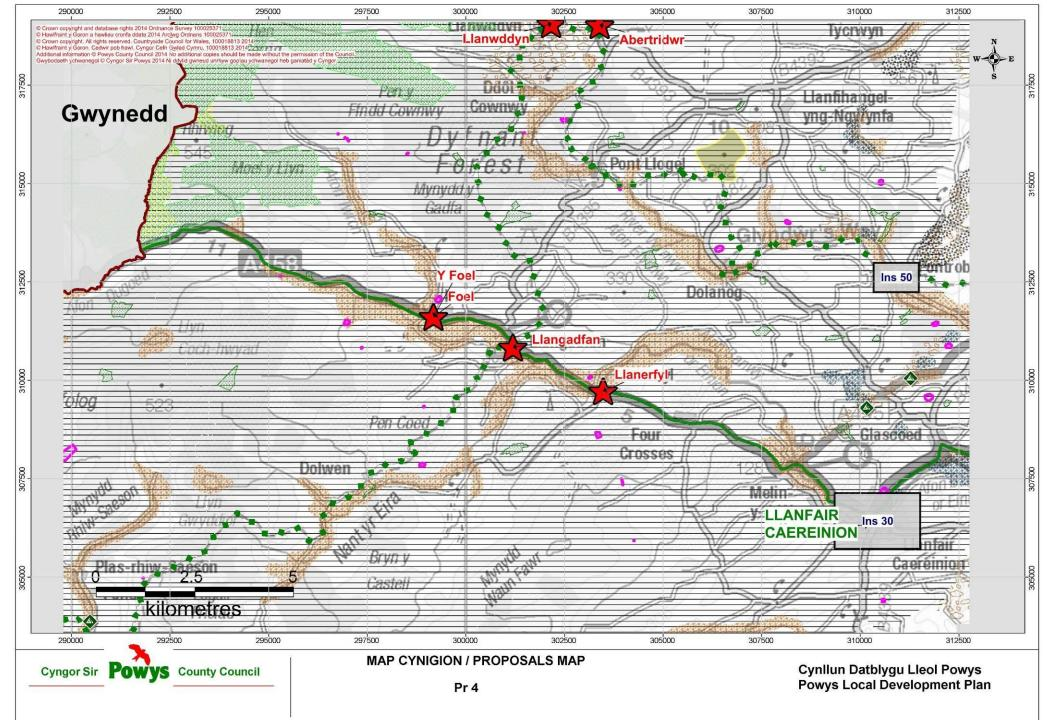
Matters Arising Change (MAC) Ref: MAC M4	Map Number / Name:	Pr 3 / Proposals Map 3
Matters Arising Change:	Reason:	
Addition of Welsh Language Strongholds to the Map	To Support Policy DM12 – Welsh Language Speaking Strongholds	





© Crown copyright and database rights 2017 Ordnance Survey 100025371.

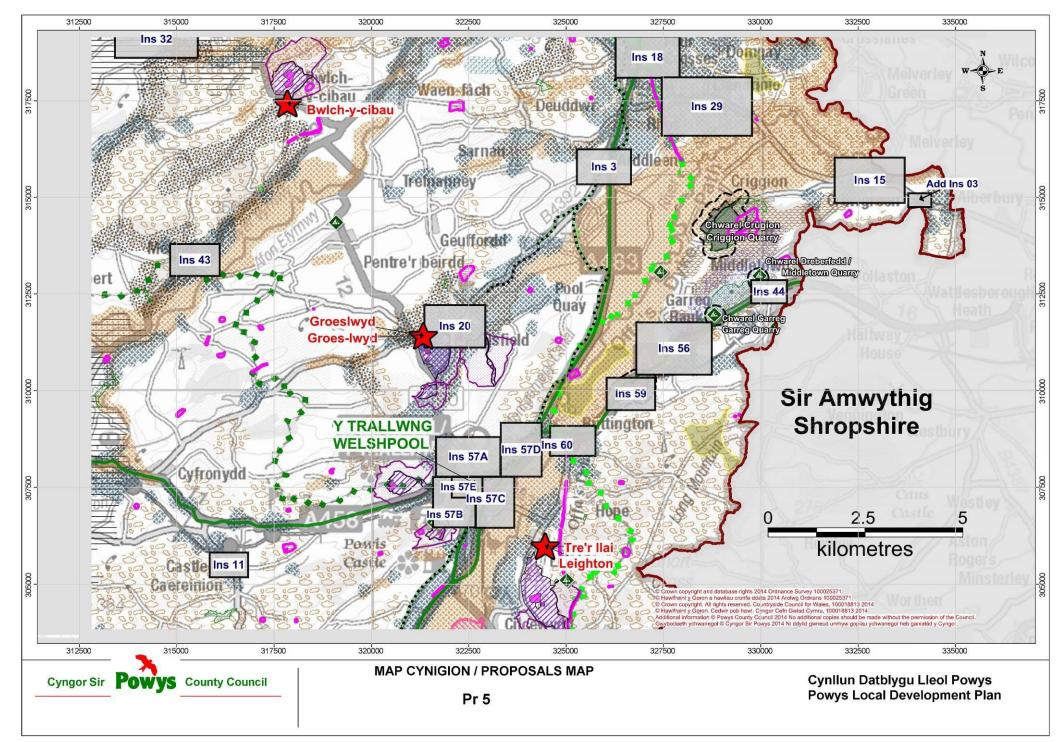
Matters Arising Change (MAC) Ref: MAC M5 (PART)	Map Number / Name:	Pr 4 / Proposals Map 4
Matters Arising Change:	Reason:	
Addition of Welsh Language Strongholds to the Map	To Support Policy DM12 – Welsh Language Speaking Strongholds	
Removal of Solar Local Search Area.	To Reflect Revised Policy RE1 – Renewable Energy	
Removal of Wind Local Search Area.	To Reflect Revised Policy RE1 – Renewable Energy	
Addition of Solar Local Search Area (x1)	To Support Revised Policy	/ RE1 – Renewable Energy





© Crown copyright and database rights 2017 Ordnance Survey 100025371.

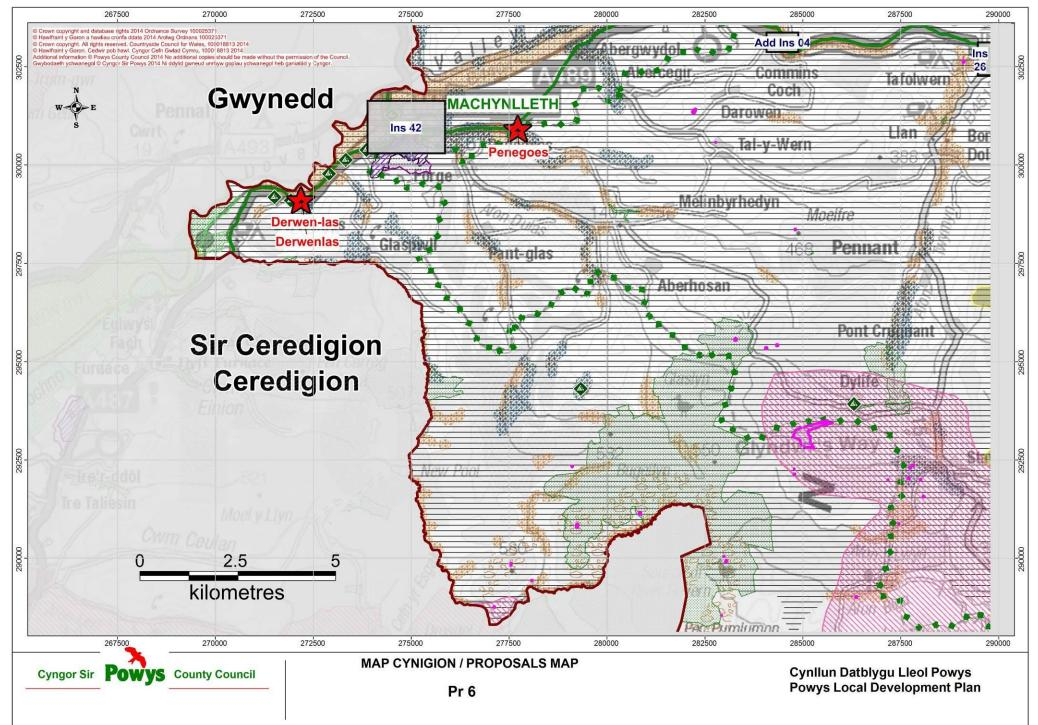
Matters Arising Change (MAC) Ref: MAC M6 (PART)	Map Number / Name:	Pr 5 / Proposals Map 5
Matters Arising Change:	Reason:	
Addition of Welsh Language Strongholds to the Map	To Support Policy DM12 – Welsh Language Speaking Strongholds	
Removal of Tertiary Coal Reserves	To Be Consistent With the Reasoned Justification To Policy DM7 – Minerals	
	Safeguarding	
Addition of Solar Local Search Areas (x3)	To Support Revised Policy	/ RE1 – Renewable Energy





© Crown copyright and database rights 2017 Ordnance Survey 100025371.

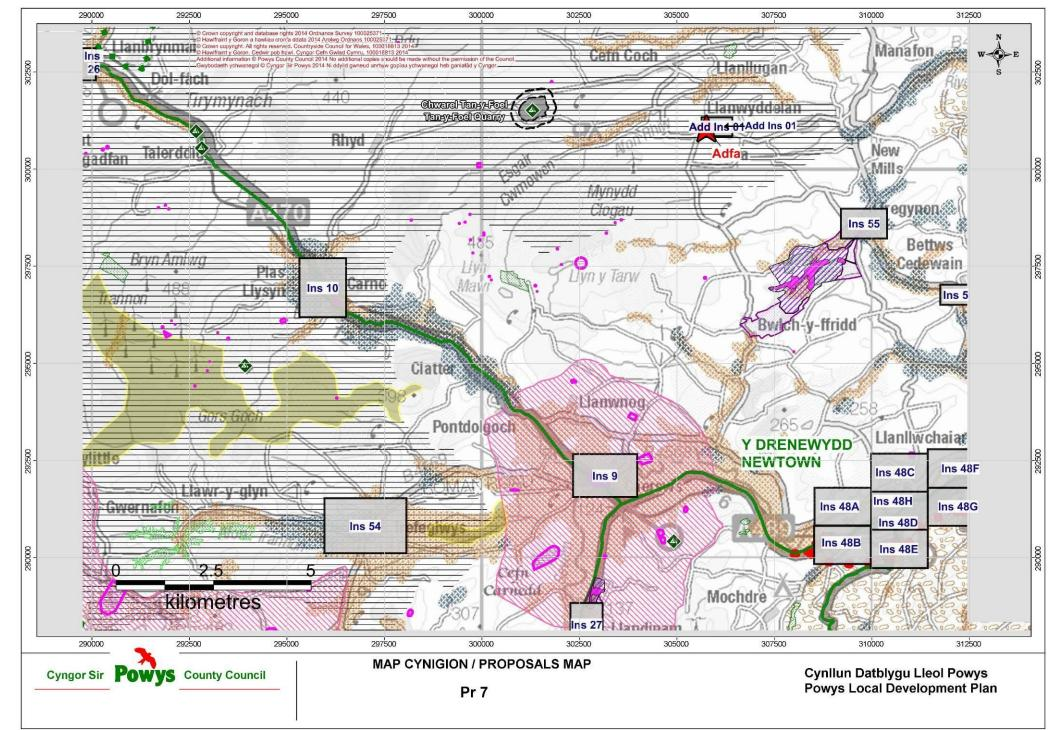
Matters Arising Change (MAC) Ref: MAC M7 (PART)	Map Number / Name:	Pr 6 / Proposals Map 6
Matters Arising Change:	Reason:	
Addition of Welsh Language Strongholds to the Map	To Support Policy DM12 -	Welsh Language Speaking Strongholds
Addition of Solar Local Search Area (x1 part)	To Support Revised Policy RE1 – Renewable Energy	
Removal of Solar Local Search Area (Oct 2016, FFC).	To Reflect Revised Policy	RE1 – Renewable Energy






© Crown copyright and database rights 2017 Ordnance Survey 100025371.

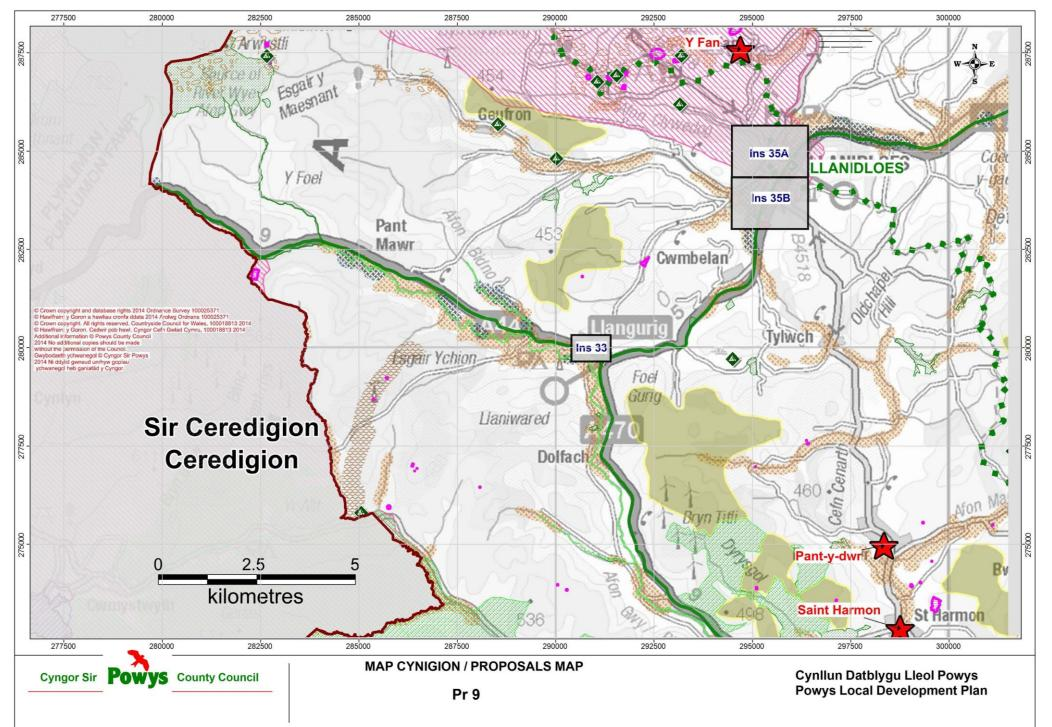
Matters Arising Change (MAC) Ref: MAC M8 (PART)	Map Number / Name:	Pr 7 / Proposals Map 7
Matters Arising Change:	Reason:	
Addition of Welsh Language Strongholds to the Map	To Support Policy DM12 -	Welsh Language Speaking Strongholds
Addition of Solar Local Search Area (x2)	To Support Revised Policy RE1 – Renewable Energy To Reflect Revised Policy RE1 – Renewable Energy	
Removal of Solar Local Search Area.		






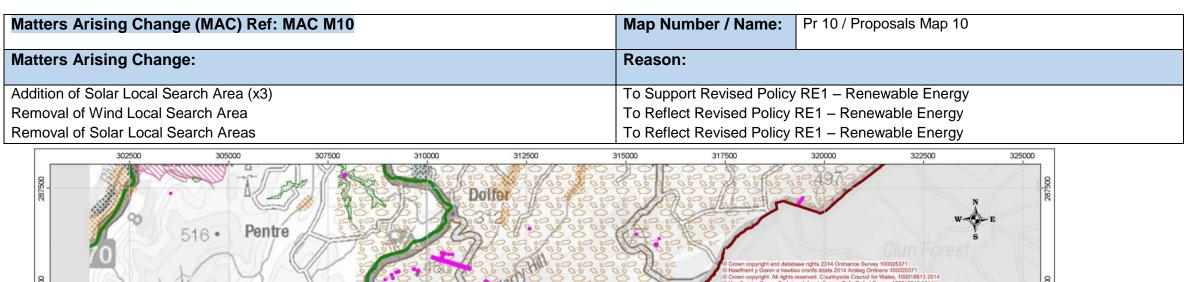
© Crown copyright and database rights 2017 Ordnance Survey 100025371.

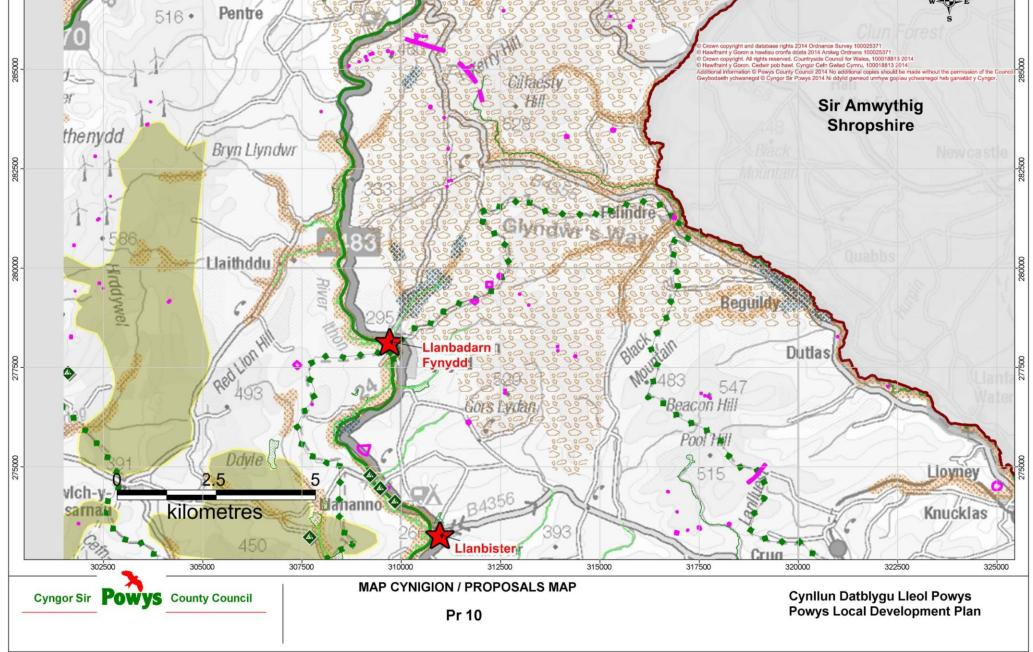
Matters Arising Change (MAC) Ref: MAC M9	Map Number / Name:	Pr 9 / Proposals Map 9
Matters Arising Change:	Reason:	
Addition of Solar Local Search Area (x5)	To Support Revised Policy RE1 – Renewable Energy	
Removal of Solar Local Search Area	To Reflect Revised Policy	RE1 – Renewable Energy





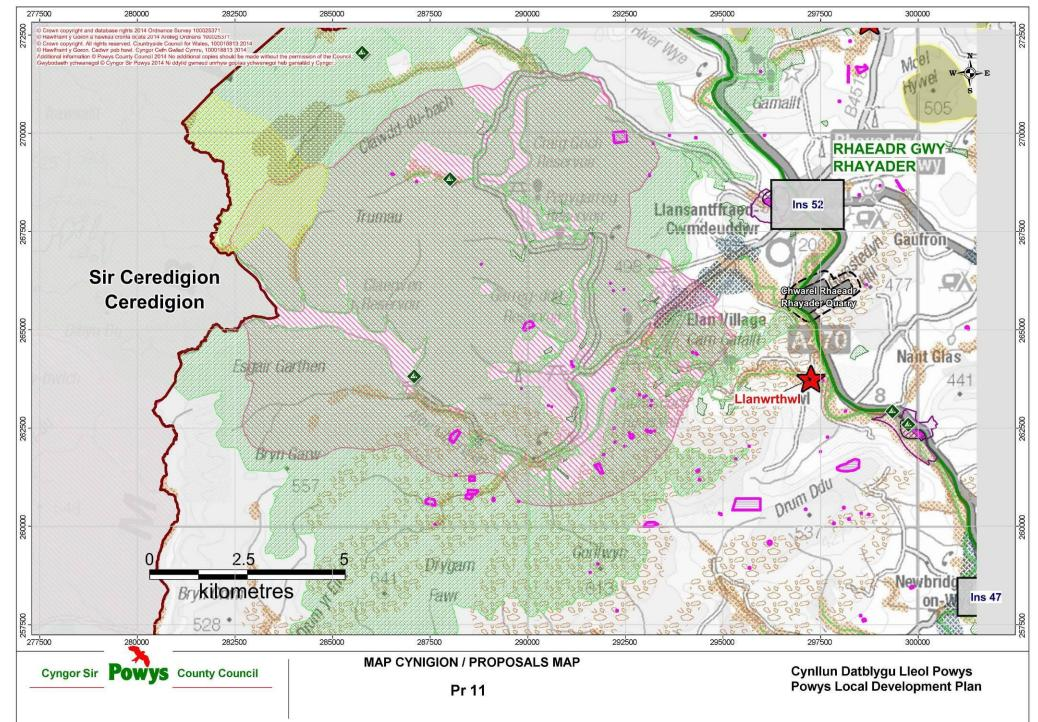
© Crown copyright and database rights 2017 Ordnance Survey 100025371.






© Crown copyright and database rights 2017 Ordnance Survey 100025371.

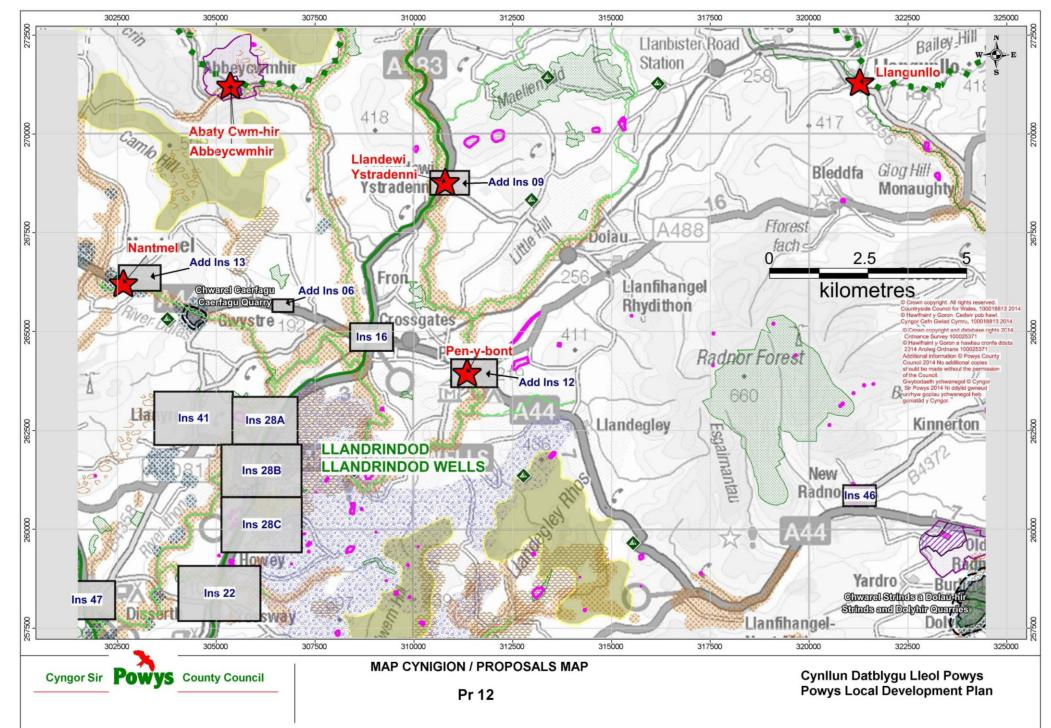
Matters Arising Change (MAC) Ref: MAC M11	Map Number / Name:	Pr 11 / Proposals Map 11
Matters Arising Change:	Reason:	
Addition of Solar Local Search Area (x1)	To Support Revised Policy RE1 – Renewable Energy	
Removal of Wind Local Search Area	To Reflect Revised Policy RE1 – Renewable Energy	
Removal of Solar Local Search Areas	To Reflect Revised Policy RE1 – Renewable Energy	






© Crown copyright and database rights 2017 Ordnance Survey 100025371.

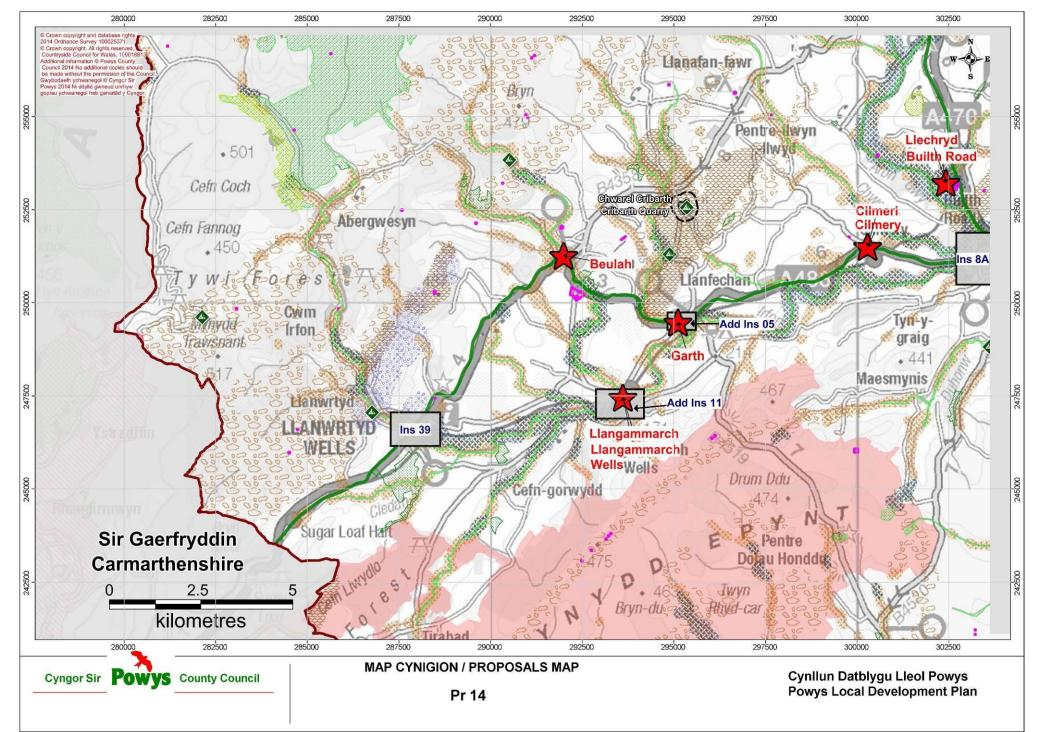
Matters Arising Change (MAC) Ref: MAC M12	Map Number / Name:	Pr 12 / Proposals Map 12
Matters Arising Change:	Reason:	
Addition of Solar Local Search Area (x4)	To Support Revised Policy RE1 – Renewable Energy	
Removal of Wind Local Search Areas	To Reflect Revised Policy RE1 – Renewable Energy	
Removal of Solar Local Search Areas	To Reflect Revised Policy	RE1 – Renewable Energy






© Crown copyright and database rights 2017 Ordnance Survey 100025371.

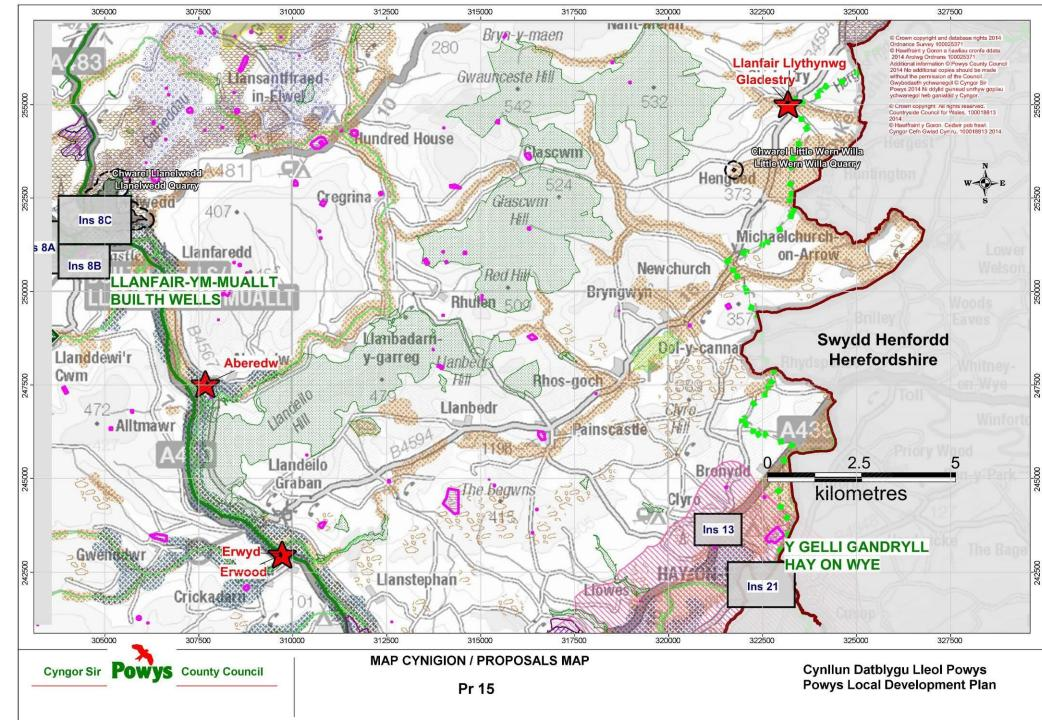
Matters Arising Change (MAC) Ref: MAC M13	Map Number / Name:	Pr 14 / Proposals Map 14
Matters Arising Change:	Reason:	
Removal of Solar Local Search Areas	To Reflect Revised Policy	RE1 – Renewable Energy
Removal of Wind Local Search Areas	To Reflect Revised Policy	RE1 – Renewable Energy






© Crown copyright and database rights 2017 Ordnance Survey 100025371.

Matters Arising Change (MAC) Ref: MAC M14	Map Number / Name:	Pr 15 / Proposals Map 15
Matters Arising Change:	Reason:	
Addition of Solar Local Search Area (x1 part)	To Support Revised Policy RE1 – Renewable Energy	
Removal of Wind Local Search Areas	To Reflect Revised Policy RE1 – Renewable Energy	
Removal of Solar Local Search Area	To Reflect Revised Policy	RE1 – Renewable Energy

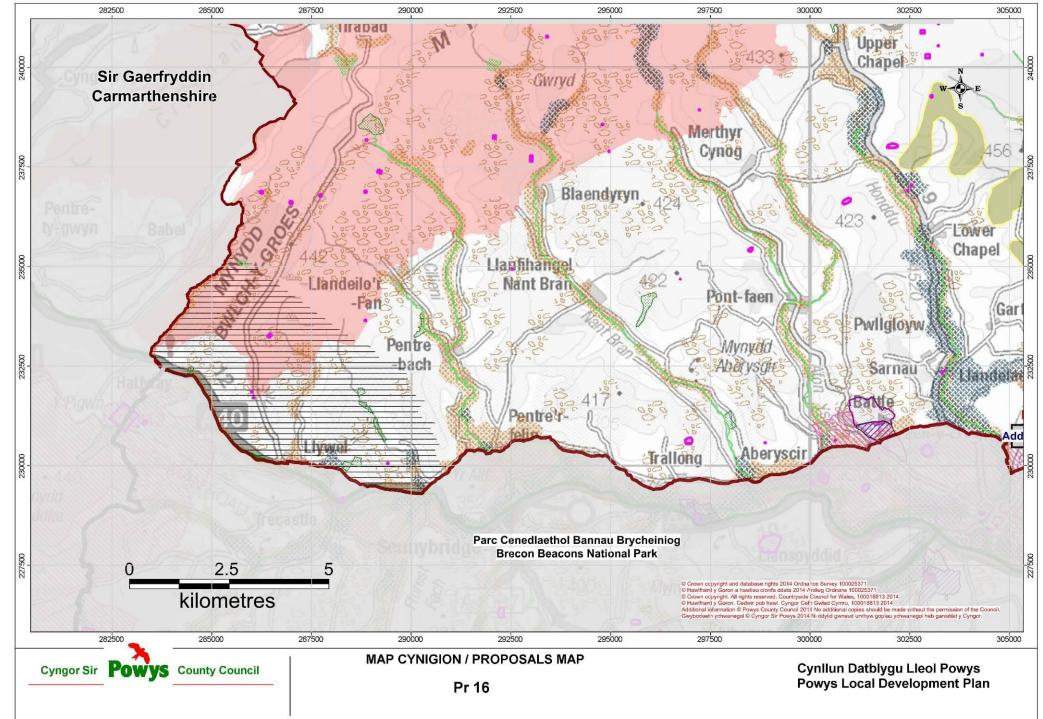




© Crown copyright and database rights 2017 Ordnance Survey 100025371.

Additional information © Powys CC (2017) No additional copies should be

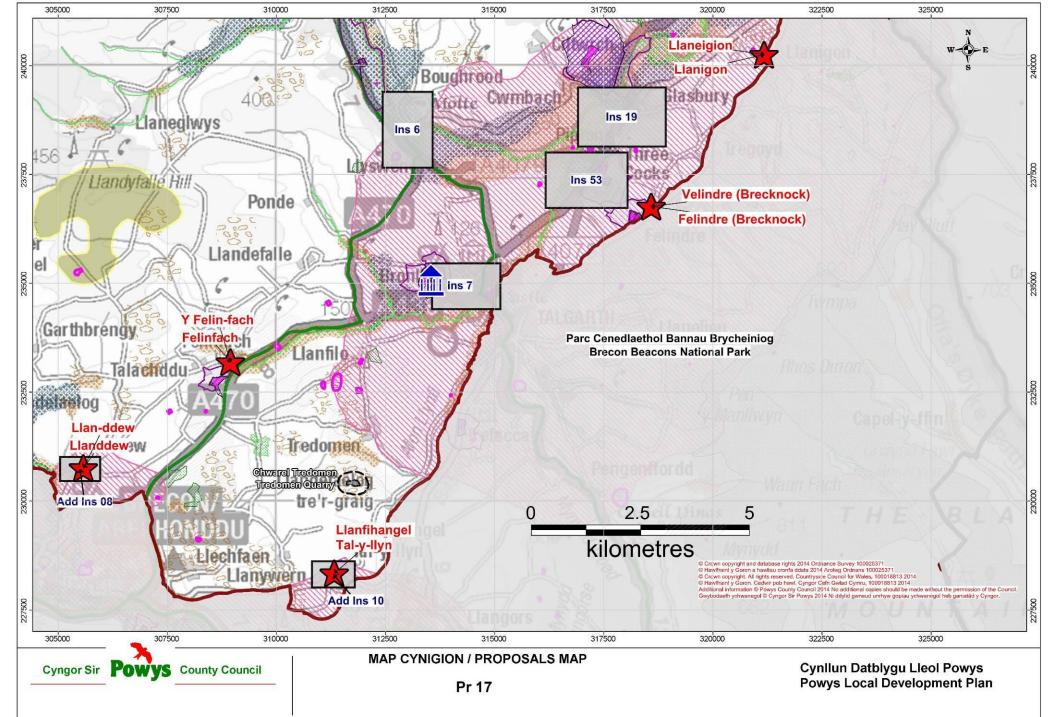
Matters Arising Change (MAC) Ref: MAC M15 (PART)	Map Number / Name:	Pr 16 / Proposals Map 16	
Matters Arising Change:	Reason:		
Addition of Welsh Language Strongholds to the Map	To Support Policy DM12 – Welsh Language Speaking Strongholds		
Addition of Solar Local Search Area (x2)	To Support Revised Policy RE1 – Renewable Energy		
Removal of Wind Local Search Area (Oct 2016, FFC).	To Reflect Revised Policy RE1 – Renewable Energy		
Removal of Solar Local Search Area (Oct 2016, FFC).	To Reflect Revised Policy	RE1 – Renewable Energy	






© Crown copyright and database rights 2017 Ordnance Survey 100025371.

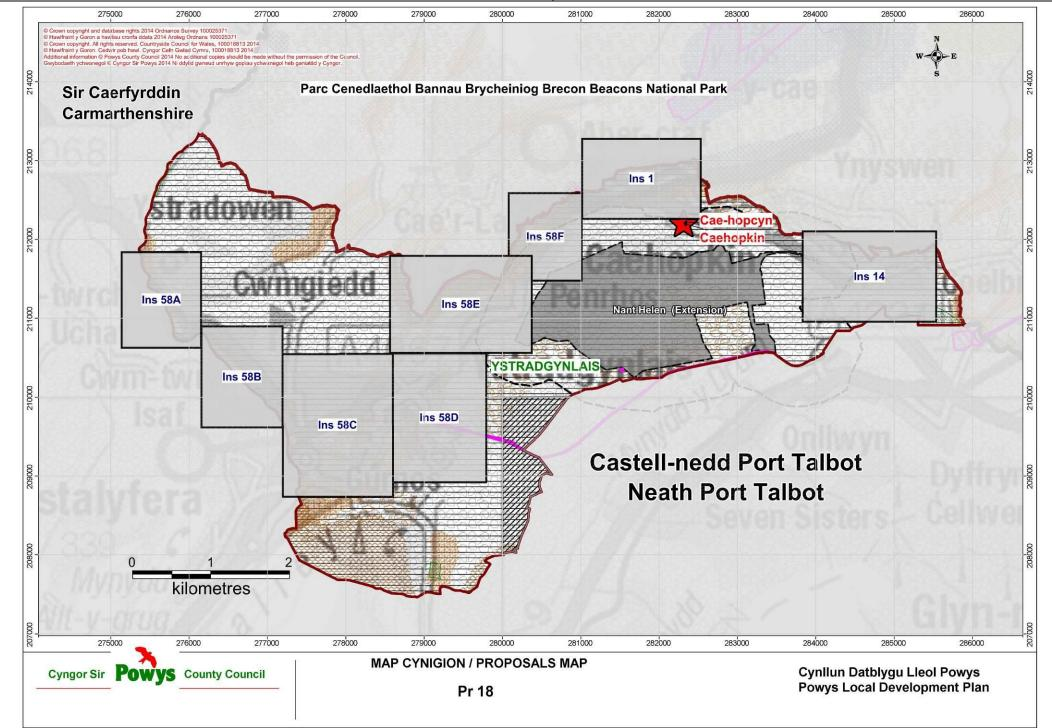
Matters Arising Change (MAC) Ref: MAC M16	Map Number / Name:	Pr 17 / Proposals Map 17	
Matters Arising Change:	Reason:		
Addition of Solar Local Search Area (x1)	To Support Revised Policy RE1 – Renewable Energy		
Addition of Bronllys Health Park Symbol	To Support Policy E5 – Bronllys Health Park		
Removal of Wind Local Search Area	To Reflect Revised Policy RE1 – Renewable Energy		
Removal of Solar Local Search Area	To Reflect Revised Policy RE1 – Renewable Energy		





© Crown copyright and database rights 2017 Ordnance Survey 100025371.

Matters Arising Change (MAC) Ref: MAC M17 (PART)	Map Number / Name:	Pr 18 / Proposals Map 18	
Matters Arising Change:	Reason: To Support Policy DM12 – Welsh Language Speaking Strongholds		
Addition of Welsh Language Strongholds to the Map			
Removal of Tertiary Coal Reserves	To Be Consistent With the Reasoned Justification To Policy DM7 – Minerals		
	Safeguarding		
Removal of Solar Local Search Areas	To Reflect Revised Policy RE1 – Renewable Energy		





© Crown copyright and database rights 2017 Ordnance Survey 100025371.